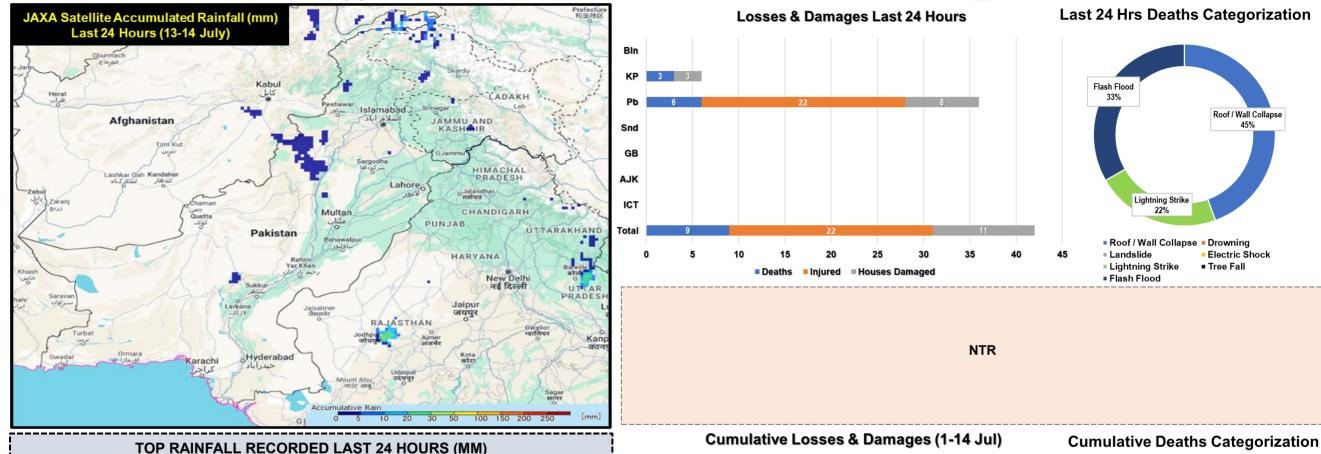


NDMA MONSOON 2024 UPDATE NO. 014 (14 JUL - 1330 HRS)





TOP RAINFALL RECORDED LAST 24 HOURS (MM)

Balochistan. Zhob 8, Barkhan 2

Khyber Pakhtunkhwa. Bannu 12, Besham 10, DI Khan 3, Bajaur Pasht 3, Drosh 2, Chitral 1,

Pattan 1

Punjab. Bahawalpur 42, Alexandra Bridge 1, Marala 1

Sindh. Nil

Gilgit-Baltistan. Bagrote 3, Astore 1, Bunji 1

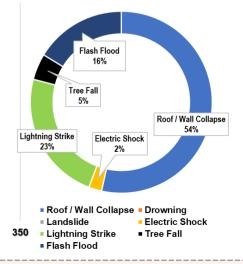
State of AJ&K. Muzaffarabad 8

ICT. Nil

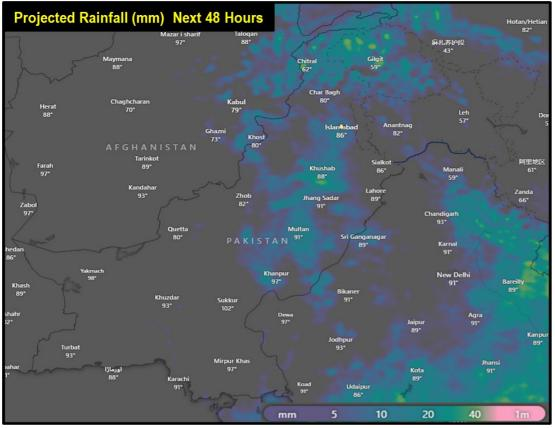
Data Source: PMD / FFD

Bln Snd 63 13 GB AJK 💆 ICT

Injured Houses Damaged



Note: Losses / Damages data is provided by PDMAs / GBDMA / SDMA / Govt Depts and is preliminary.



Pakistan Reservoirs Data (14 Jul - 0600 hours)								
Details		Tarbela Dam	Mangla Dam					
MCL (Feet)		1,550.00	1,242.00					
Dead Level (Feet)		1,402.00	1,050.00					
Water Level (Feet)		1,524.20	1,194.60					
Change Last 24 hrs (Feet)		+0.86	+0.60					
Storage (MAF)	Max	5.809	7.356					
	Present	4.343	3.926					
Change Last 24 hrs		+0.044	+0.036					
% Dam Filled		75.00	53.95					
% Change Last 24 hrs		+1.00	+0.49					
Data Source: WAPDA								

Indian Dams Data (12 Jul - 0600 hours)								
Details		Bhakra	Pong	Thein				
MCL (Feet)		1,680.00	1,390.00	1,732.00				
Water Level (Feet)		1,596.83	1,315.39	1,646.34				
Change (Feet)		+6.43	+8.6	+0.1				
Storage (MAF)	Max	5.050	4.991	1.900				
	Present	1.846	1.194	0.583				
Change		+0.15	+0.27	0				
% Dam Filled		37	24	31				
% Change		+3	+5	0				
Data Source: PCIW								

		FFD Discharge Report Recorded at: 14-Jul-2024 12:00 PST					
River	Site	Inflow	Inflow		Outflow		
Indus	Tarbela	187,000	>>	263,000	LOW		
	Kalabagh	224,446	~	216,456	NORMA		
	Chashma	231,451	>>	224,851	NORMA		
	Taunsa	200,300	\rightarrow	181,800	NORMA		
	Guddu	192,897	~	155,136	NORMA		
	Sukkur	140,276	-	86,866	NORMA		
	Kotri	48,160	~	5,425	NORMA		
Kabul	Nowshera	64,900	>>	64,900	Low		
Jhelum	Mangla	27,000	>>	15,000	NORM		
	Rasul	13,203	*	0	NORM		
Chenab	Marala	49,943	/	22,218	NORM		
	Khanki	42,167	~	34,180	NORM		
	Q.Abad	38,616	W.	22,616	NORM		
	Trimmu	32,422	~	17,172	NORM		
	Panjnad	30,729	'	16,949	NORM		
Ravi	Jassar	4,828	>>	4,828	NORMA		
	Shahdara	14,945	\rightarrow	14,945	NORM		
	Balloki	36,365	\rightarrow	9,265	NORM		
	Sidhnai	17,405	\rightarrow	3,305	NORMA		
Sutlej	GS Wala	3,620	→	3,620	NORMA		
	Sulemanki	19,207	\rightarrow	7,997	NORMA		
	Islam	8,427	→	7,027	NORMA		

Forecasted Impact Next 24-48 Hours

- Balochistan. Mainly hot and humid weather is expected in most districts of the province. Rain-wind / thundershowers
 expected in eastern parts of Balochistan including Khuzdar, Kalat, Ziarat, Zhob, Barkhan, Musakhel and Shirani up to 15th July.
- Khyber Pakhtunkhwa. Rain-wind / thundershowers with isolated heavy falls expected in Dir, Chitral, Swat, Kohistan, Malakand, Bajaur, Shangla, Battagram, Buner, Kohat, Bajaur, Mohmand, Khyber, Mansehra, Abbottabad, Galiyat, Haripur, Peshawar, Mardan, Charsadda, Hangu, Kurram, Waziristan, Bannu and DI Khan up to 15th July.
- Punjab. Rain-wind / thundershowers with isolated heavy falls expected in Rawalpindi, Murree, Attock, Chakwal, Talagang, Jhelum, Mandi Bahauddin, Gujrat, Gujranwala, Hafizabad, Wazirabad, Lahore, Sheikhupura, Sialkot, Narowal, Sahiwal, Jhang, Toba Tek Singh, Nankana Sahib, Chiniot, Faisalabad, Okara, Pakpattan, Kasur, Khushab, Sargodha, Bhakkar, Mianwali, Bahawalpur, Bahawalnagar, D.G. Khan, Multan, Khanewal, Lodhran, Muzaffargarh, Rajanpur, Rahim Yar Khan and Layyah up to 15th July with occasional gaps.
- Sindh. Mainly hot and humid weather expected in most districts. Rain-wind / thundershowers likely in Tharparkar, Umerkot, Mirpurkhas and Ghotki.
- Islamabad Capital Territory. Rain-wind / thundershowers with isolated heavy falls are expected.
- **Gilgit Baltistan**. **Mainly partly cloudy** to **cloudy weather** condition expected. However, **rainfall** activity expected in Diamer, Astore, Skardu, Gilgit, Ghanche, Shigar) up to 15th July with occasional gaps.
- AJ&K. Rain-wind / thundershowers with isolated heavy falls expected in Neelum Valley, Muzaffarabad, Rawalakot, Poonch, Hattian, Bagh, Haveli, Sudhnoti, Kotli, Bhimber, Mirpur) up to 16th July with occasional gaps.
- Flash flooding and land sliding in hilly / mountainous regions of Balochistan, KP, GB and AJ&K
- Heavy falls may cause urban flooding in Peshawar, Lahore, Islamabad, Rawalpindi, Faisalabad, Sialkot, Narowal, Gujranwala and other areas.
- Heavy Falls may increase flows in local nullahs, streams of KP, Punjab and AJ&K.
- Heavy Rains-windstorms / lightning may cause roof/wall collapse of kacha houses, electric poles, billboards and solar panels.
- Increased Temperatures & Rains may trigger GLOF Incidents in vulnerable valleys of KP and GB

Guidance Issued

- PDMAs to ensure early warning & prompt response in vulnerable areas in light of forecasted conditions
- PDMAs to undertake regular public awareness on all media channels / social media to maximise general public's knowledge
 on risks associated with monsoon season; heavy rains, urban flooding, flash flooding, landslides, etc.
- **City / District Administrations** are to **ensure contingency plans** for areas vulnerable to flooding in urban centres, catering for prompt de-watering operations in flooded areas.
- NHA / FWO / Local C&W Depts to ensure pre-placement of machinery and timely restoration of damaged road linkages.
- Rescue Services, Armed Forces and leading NGOs / CSOs to ensure availability of personnel / equipment in the indicated areas & be on stand-by for rapid response.
- Ensure that public avoid crossing nullahs and keep livestock away during adverse weather conditions.
- Ensure that **public** Does Not Venture Outside during Thunderstorms and Do Not Seek Shelter Under Trees to avoid risk of lightning strike.
- Ensure that **public** undertakes adequate measures to maintain their homes from adverse effects of heavy rainfall in order to avoid roof / wall collapses.
- Additional guidance is available on NDMA Website and "Pak NDMA Alert" app available on Google Play Store and iOS App Store.